

mulch, toppings and aggregates, native

10am - 4.30pm. Adults \$10 entry. Under

816 Mount Macedon Rd. Mount Macedor

Map: E7 📃

A great place for a party, wedding, or with a large and small hall, commercial

52 Smith Street, Macedon

MOUNT MACEDON

Tour Map & Directory

Country character at the city's edge





mountmacedon.org.au



THE COFFEE IS HOT, THE CAKES ARE FRES H AND FOOD IS D

FRESH COFFEE

MADE WITH FRESHLY ROASTED BEANS, **GROUND TO ORDER**





MUFFINS

BAKED FREASH DAILY FROM ORGANIC INGREDIENTS, MADE WITH LOVE

HOMEMADE FOODS

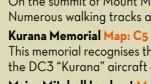
GOURMET FOOD SERVERED UP IN A HOMELY ENVIRONMENT le Serve Pies, Quiches, Burgers, Bacon Egg Rolls & Home Made Meals



OPEN 7 DAYS 6:00 TO 7:30PM





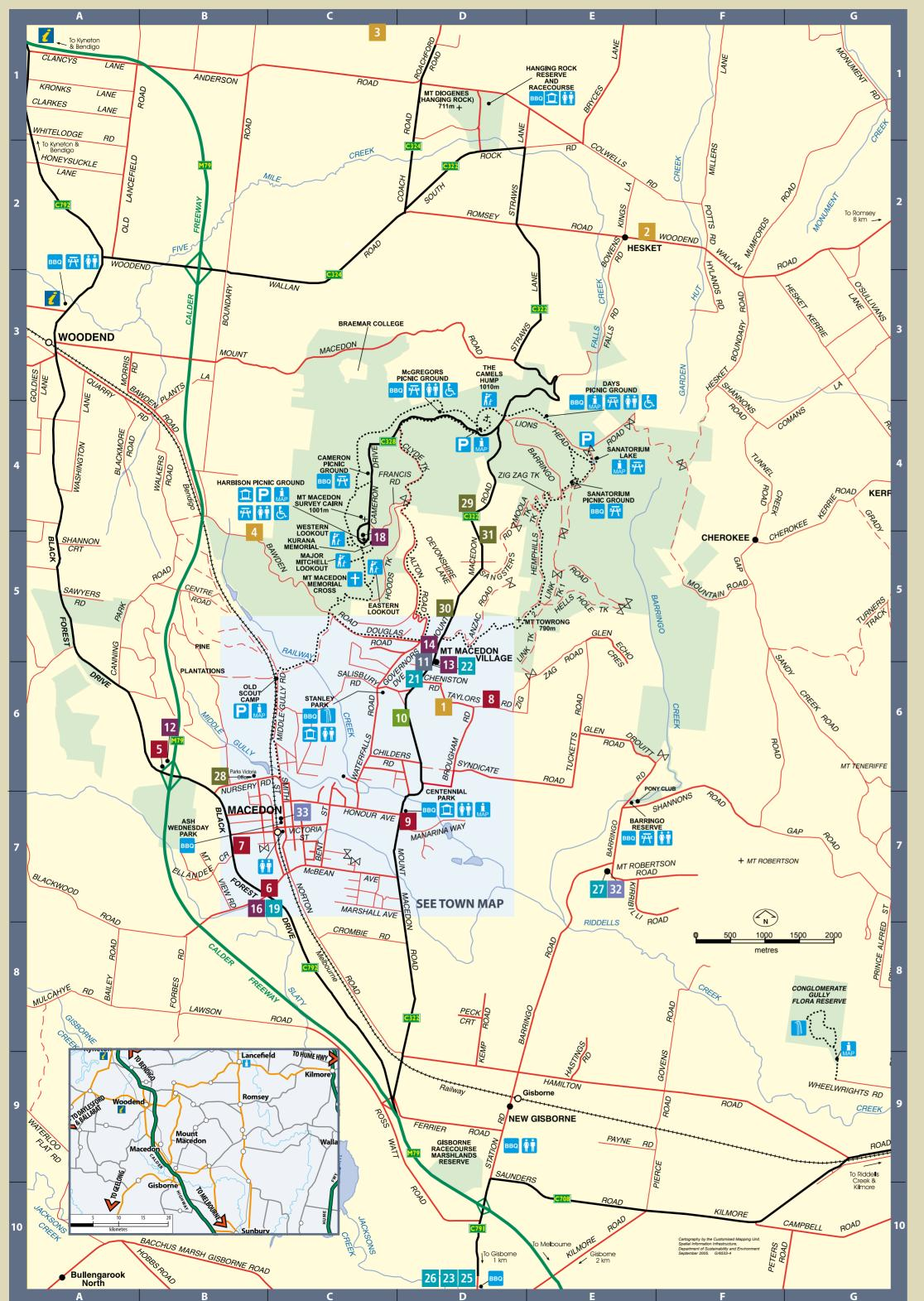


Memorial Cross Map: C5 With glorious views, the Cross commemorates those who gave their lives in the 1914 - 1918 war. The Cross is 21m in height and 1001m above sea level, the original structure was unveiled in 1935, but due to storm and fire damage, it was replaced in 1995.

Trigonometry Cairn Map: C5 Stanley Park Map: C6 Ash Wednesday Park Map:C7

Macedon Horse Trough Map: C7 The horse trough and hitching rail is located opposite the hotel next to the public amenities. The horse trough reinstates the horse trough damaged in the 1983 bushfires. These horse troughs were placed throughout Australia to provide water for the many animals that travelled long journeys throughout the vast countryside.





Places Of Interest

Macedon Regional Park Map: C5

On the summit of Mount Macedon is Macedon Regional Park. Numerous walking tracks and picnic grounds are provided.

This memorial recognises the 50th anniversary and commemorates the DC3 "Kurana" aircraft disaster in 1948.

Major Mitchell Lookout Map: C5

The plague erected at this lookout commemorates the naming on 30th December 1836 of Mount Macedon by Major Thomas Mitchell, Surveyor General of the Colony of NSW.

Erected in 1853, the Cairn is on the exit road from the Cross Reserve. From this point, all surveys in this district originated.

Situated in Salisbury Road where Turitable Creek cascades over an ancient lava flow. There are BBQ facilities, tennis courts, playground equipment and pleasant walking tracks.

A leafy picturesque park that provides playground equipment, undercover BBQ facilities for visitors and locals. The park was born as a phoenix to commemorate the Ash Wednesday bushfires of 1983 and is a short distance from the Macedon Railway station.

Camels Hump Map: D4

The Camels Hump is the highest point in the Macedon Ranges, with a lookout offering visitors spectacular views. This is one of three local rocky outcrops formed by volcanic action millions of years ago. Private Gardens Map: D5

Many gardens at Macedon and Mount Macedon are opened to the public for the 'Open Gardens Victoria'. "Forest Glade" on Mount Macedon Road is open all year round. "The Stokes Collection" at Forest Glade is the largest 18th and 19th Century antique collection in the Southern Hemisphere. The Duneira garden and homestead can be viewed by appointment.

Centennial Park Map: D7


A leafy picturesque park located at the intersection of Honour Avenue and Mount Macedon Road Macedon that provides undercover BBQ facilities and public amenities. View the collection of stone statues depicting the area's history.

Sanatorium Lake Map: E4

This man-made lake, famous for its intense reflections, was built to provide water supply for a proposed Sanatorium for tuberculosis patients. Although it was not built at this site, the lake remains as a tranquil place and as a reminder of advances made in medical science over the years.

Things To Do For details see mountmacedon.org.au

- View the spectacular Autumn colours of Honour Avenue and the surrounding district during the Autumn season throughout the area.
- Enjoy walking, running, cycling or horseback riding on the many trails throughout the Macedon Regional Park or linking local villages.
- Experience Anti-Gravity Hill.
- Visit the local markets and experience local produce from the many boutique farms.
- Visit a variety of art galleries, private collections and gardens.
- Have fun and picnic at the horse races at magical Hanging Rock.



ur's drive from Melbourne. Made famous in Joan Lindsc icnic at Hanging Rock, and Peter Weir's film of the same title, 'The ock' is home to numerous events throughout the year and is an ico or visitors and locals alike.



P: 1800 244 711 or 03 5421 1469 (BH) er on duty **0418 373 032** h Rock Rd, Woodend

• Take a bus tour or simply visit and enjoy the flavours of the Macedon Regions' cool climate wines and cuisines available at the annual Wine and Food Budburst Festival.

- Experience the Winter Arts Festival, concerts, galleries and workshops all year round.
- Enjoy the many attractions and stay at a wide selection of retreats and accommodation set among the beautiful garden settings and offering a tranquil, relaxing stay.



